
SAT : INSAT-3D IMG IMG_TIR1_TEMP 10.8 um 25-11-2020/(0530 to 0557) GMT

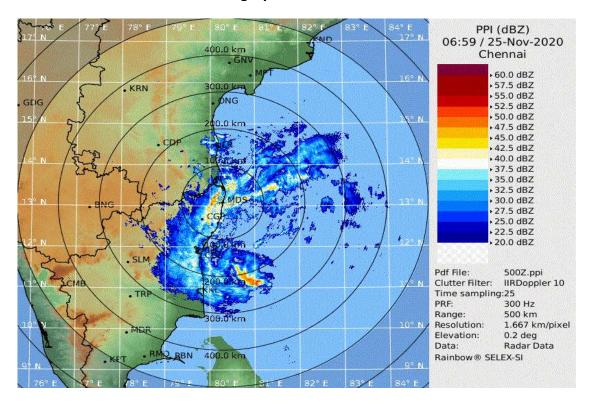
25-11-2020/(1100 to 1127) IST

L1C Mercator

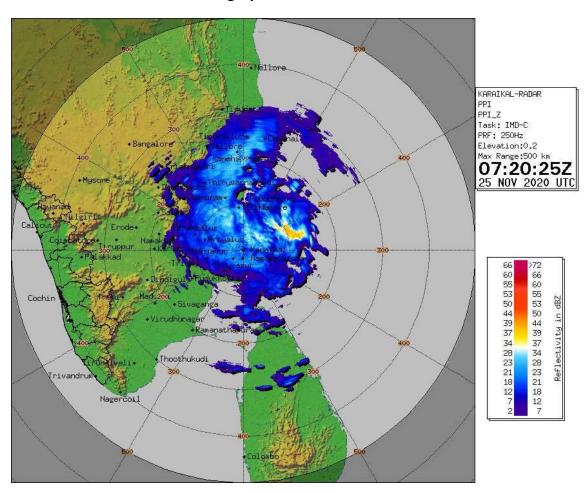




DWR Chennai Imagery based on 1230 IST of 25th November



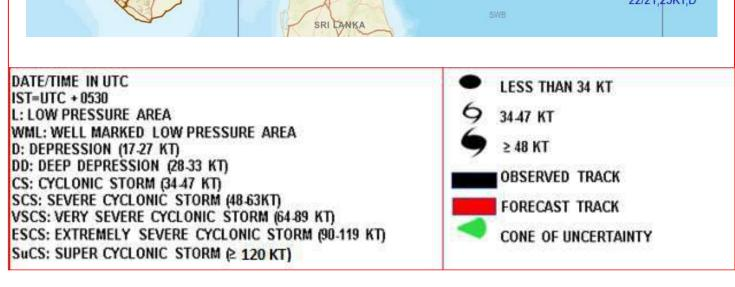
DWR Karaikal Imagery based on 1250 IST of 25th November





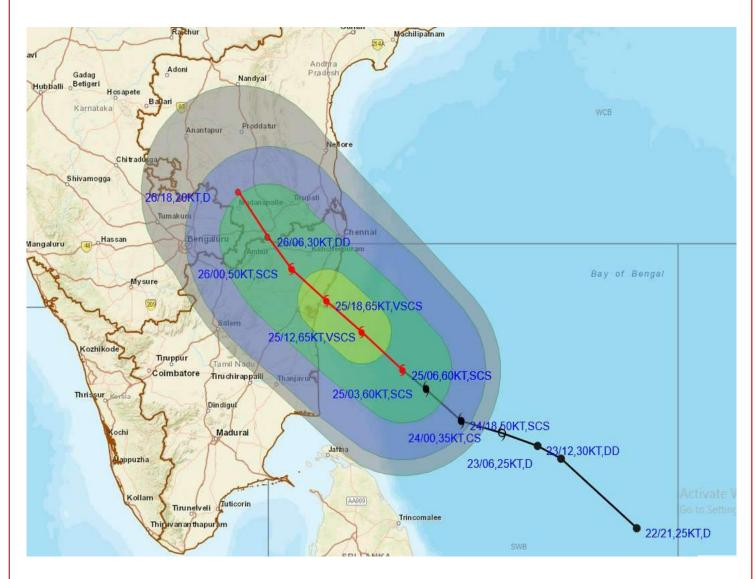
OBSERVED AND FORECAST TRACK ALONGWITH CONE OF UNCERTAINITY OF SEVERE CYCLONIC STORM NIVAR OVER SOUTHWEST BAY OF BENGAL BASED ON 0600UTC OF 25TH NOVEMBER, 2020.







OBSERVED AND FORECAST TRACK ALONGWITH QUADRANT WIND DISTRIBUTION OF SEVERE CYCLONIC STORM NIVAR OVER SOUTHWEST BAY OF BENGAL BASED ON 0600UTC OF 25THNOVEMBER, 2020





L: LOW PRESSURE AREA

WML: WELL MARKED LOW PRESSURE AREA

D: DEPRESSION (17-27 KT)

DD: DEEP DEPRESSION (28-33 KT)

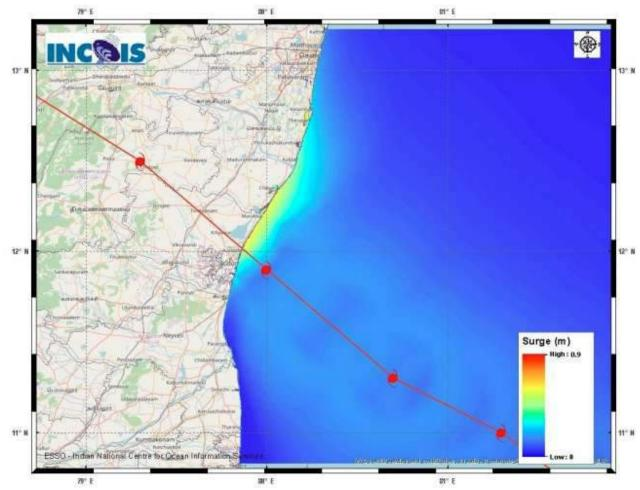
CS: CYCLONIC STORM (34.47 KT)
SCS: SEVERE CYCLONIC STORM (48.63KT)
VSCS: VERY SEVERE CYCLONIC STORM (64.89 KT)

ESCS: EXTREMELY SEVERE CYCLONIC STORM (90-119 KT)

SuCS: SUPER CYCLONIC STORM @ 120 KT)

_		
•	LESS THAN 34 KT	
6	34.47 KT	
6	≥ 48 KT	
	OBSERVED TRACK	
	FORECAST TRACK	
	CONE OF UNCERTAINTY	
AREA	OF MAXIMUM SUSTAINED WIND SPEED:	
	28-33 KT (52-61 KMPH)	
	34-49 KT (62-91 KMPH)	
-	50-63 KT (92-117 KMPH)	
	≥ 64 KT (≥118 KMPH)	

IMPACT OVER THE SEA							
MSW (knot/kmph)	Impact	Action					
28-33 (52-61)	Very rough seas	Total suspension of fishing operations					
34-49 (62-91)	High to very high seas	Total suspension of fishing operations					
50-63 (92-117)	Very high seas	Total suspension of fishing operations					
≥ 64 (≥118)	Phenomenal	Total suspension of fishing operations					



Expected Maximum Storm Surge \star 0.9m Near Kancheepuram & Villupuram, Tamil Nadu Expected Maximum Inundation Extent 0.3 Km near Nagapattinam.

STORM SURGE HEIGHT INFORMATION:

* The below listed surge heights are over and above astronomical tide.

MANDAL/TALUK	DISTRICT	STATE / UNION TERRITORY	NEAREST PLACE OF HABITATION	STORM SURGE (m) *	EXPECTED INUNDATION EXTENT (km)
Chengalpattu	Kancheepuram	Tamil Nadu	Thiruporur	0.4-0.9	Upto 0.2
Cheyyur	Kancheepuram	Tamil Nadu	Kadalur	0.4-0.6	Nil
Cuddalore	Cuddalore	Tamil Nadu	Cuddalore	0.3-0.5	Nil
Mannargudi	Thiruvarur	Tamil Nadu	Thiruvarur	0.2-0.5	Upto 0.14
Puducherry	Puducherry	Puducherry	Bahour Commune Panchayat	0.4-0.5	Nil
Tindivanam	Viluppuram	Tamil Nadu	Ozhukarai Municipality	0.5-0.7	Upto 0.2
Tirutturaippundi	Nagapattinam	Tamil Nadu	Vaimedu west	0.2-0.7	Upto 0.3